

Environmental Statement

Volume 7, Annex 3.9: Bat roost survey technical report – Part 2

Document Number: MOCNS-J3303-RPS-10103 Document Reference: F7.3.9 APFP Regulations: 5(2)(a) February 2024 F01

Image of an offshore wind farm

Document status					
Version	Purpose of document	Authored by	Reviewed by	Approved by	Review date
F01	Application	RPS	Mona Offshore Wind Ltd	Mona Offshore Wind Ltd	February 2024
Prepared by:			Prepared for:		
RPS			Mona Offshore Wind Ltd.		

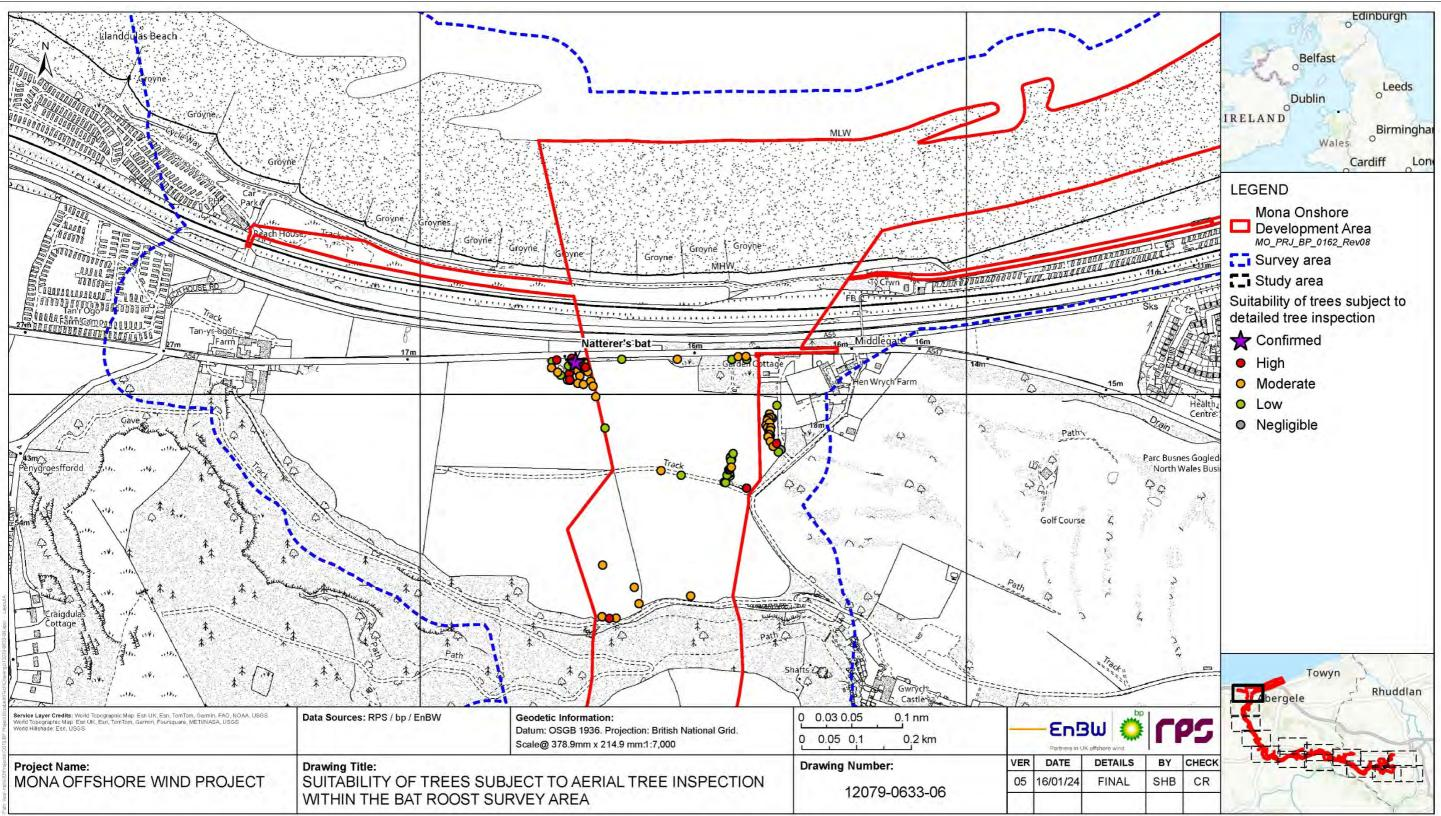


Figure 1.17: Suitability of trees subject to aerial tree inspection within the bat roost survey area.



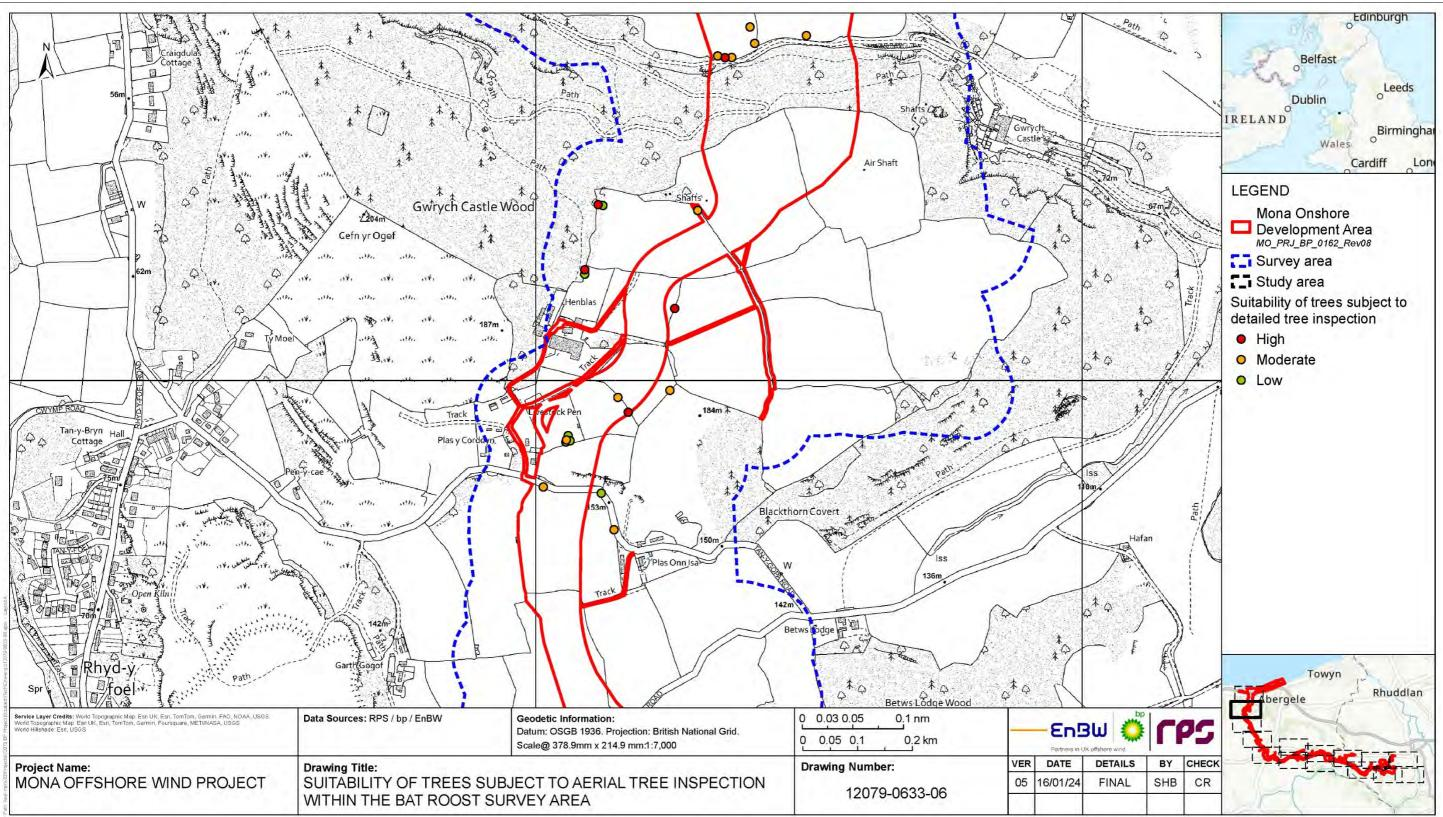


Figure 1.18: Suitability of trees subject to aerial tree inspection within the bat roost survey area.



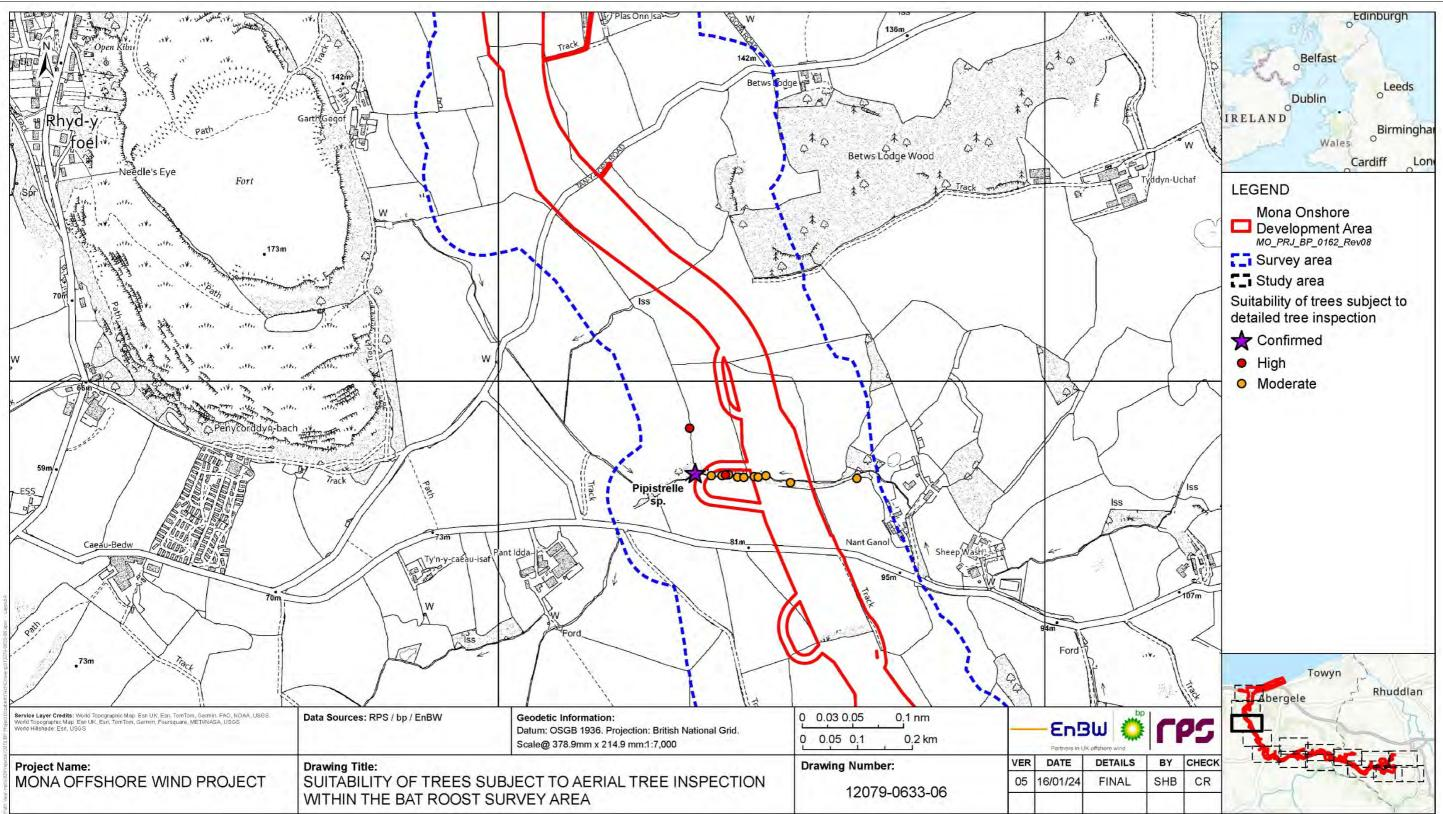


Figure 1.19: Suitability of trees subject to aerial tree inspection within the bat roost survey area.



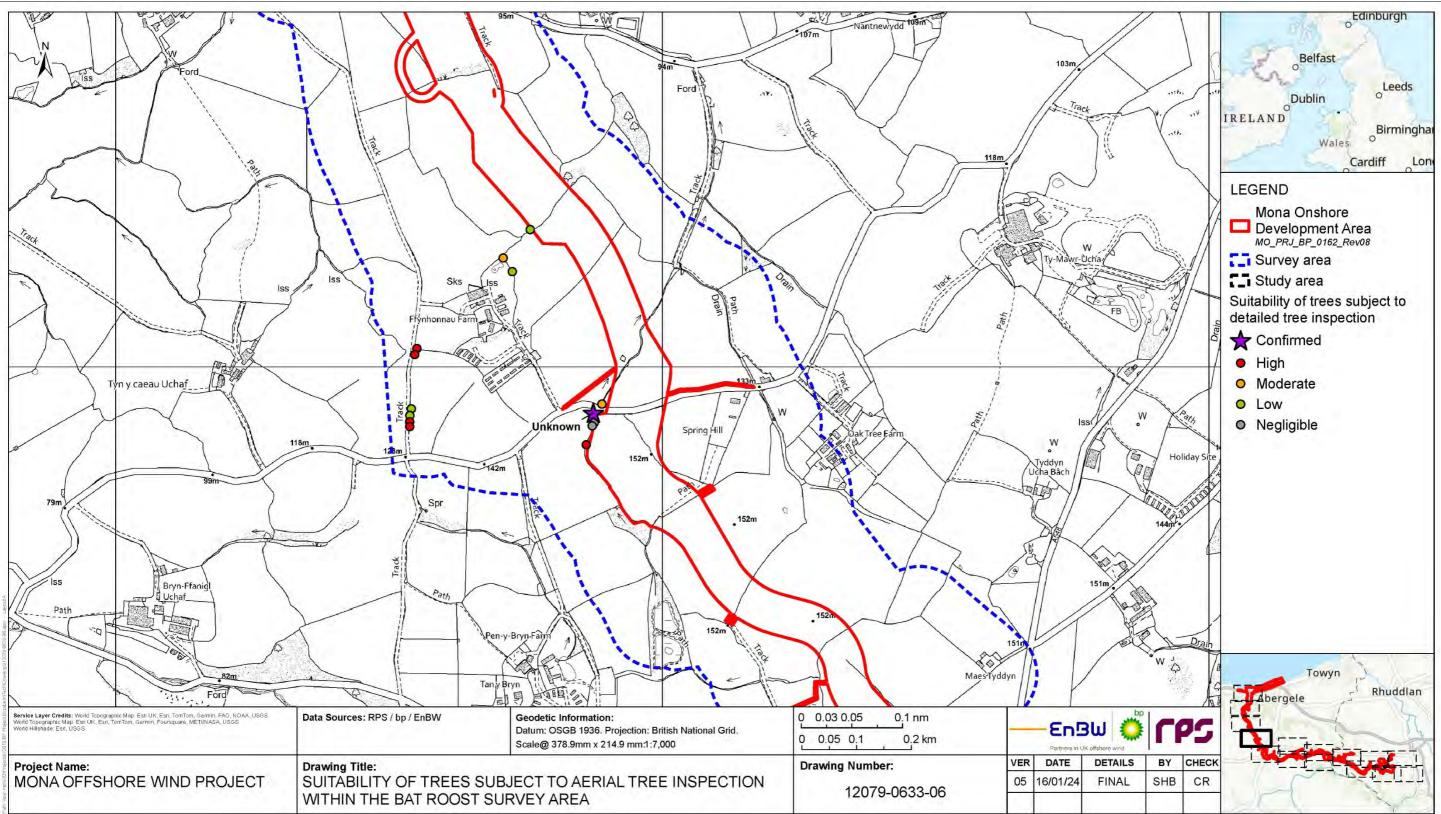


Figure 1.20: Suitability of trees subject to aerial tree inspection within the bat roost survey area.



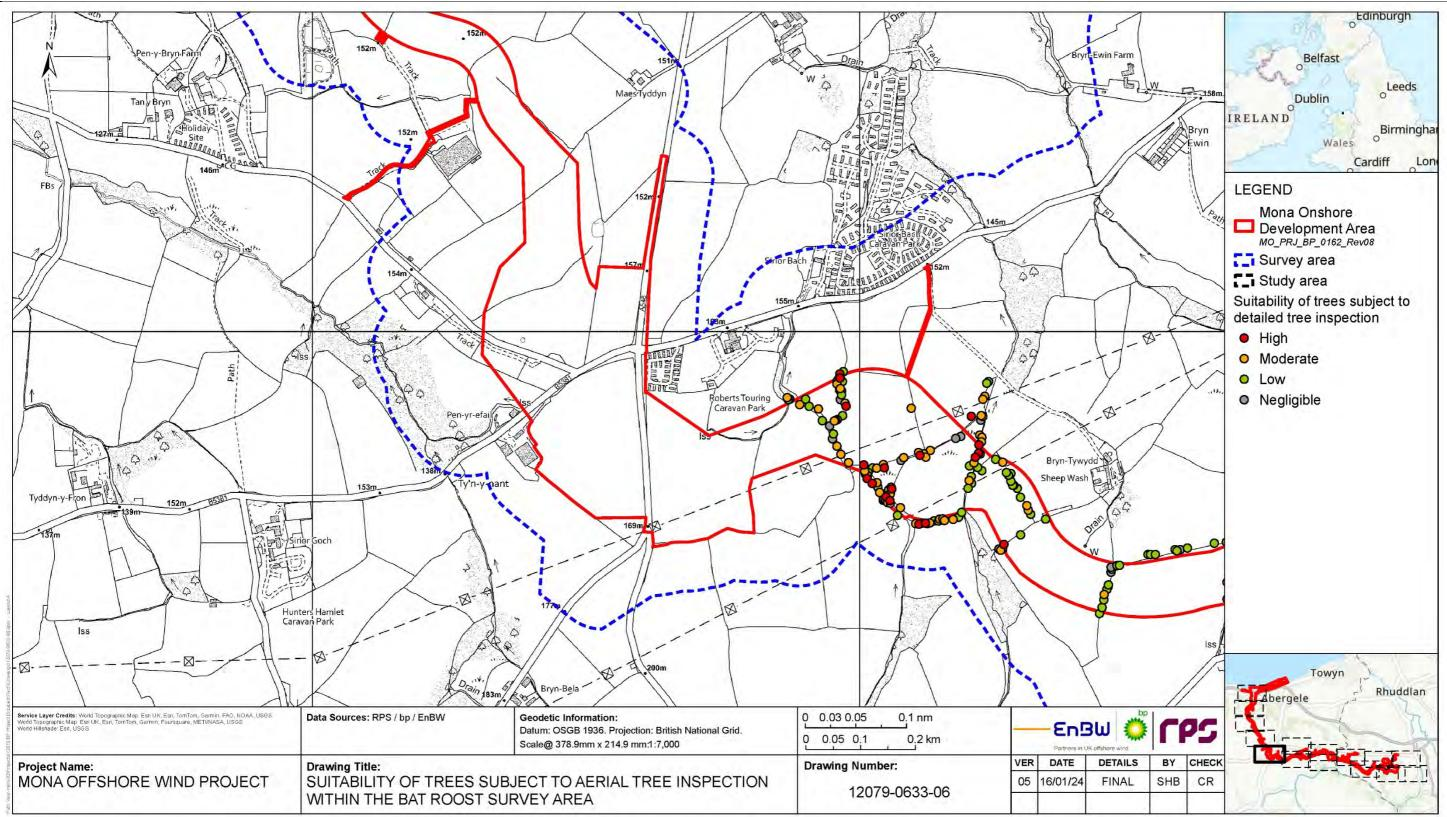


Figure 1.21: Suitability of trees subject to aerial tree inspection within the bat roost survey area.



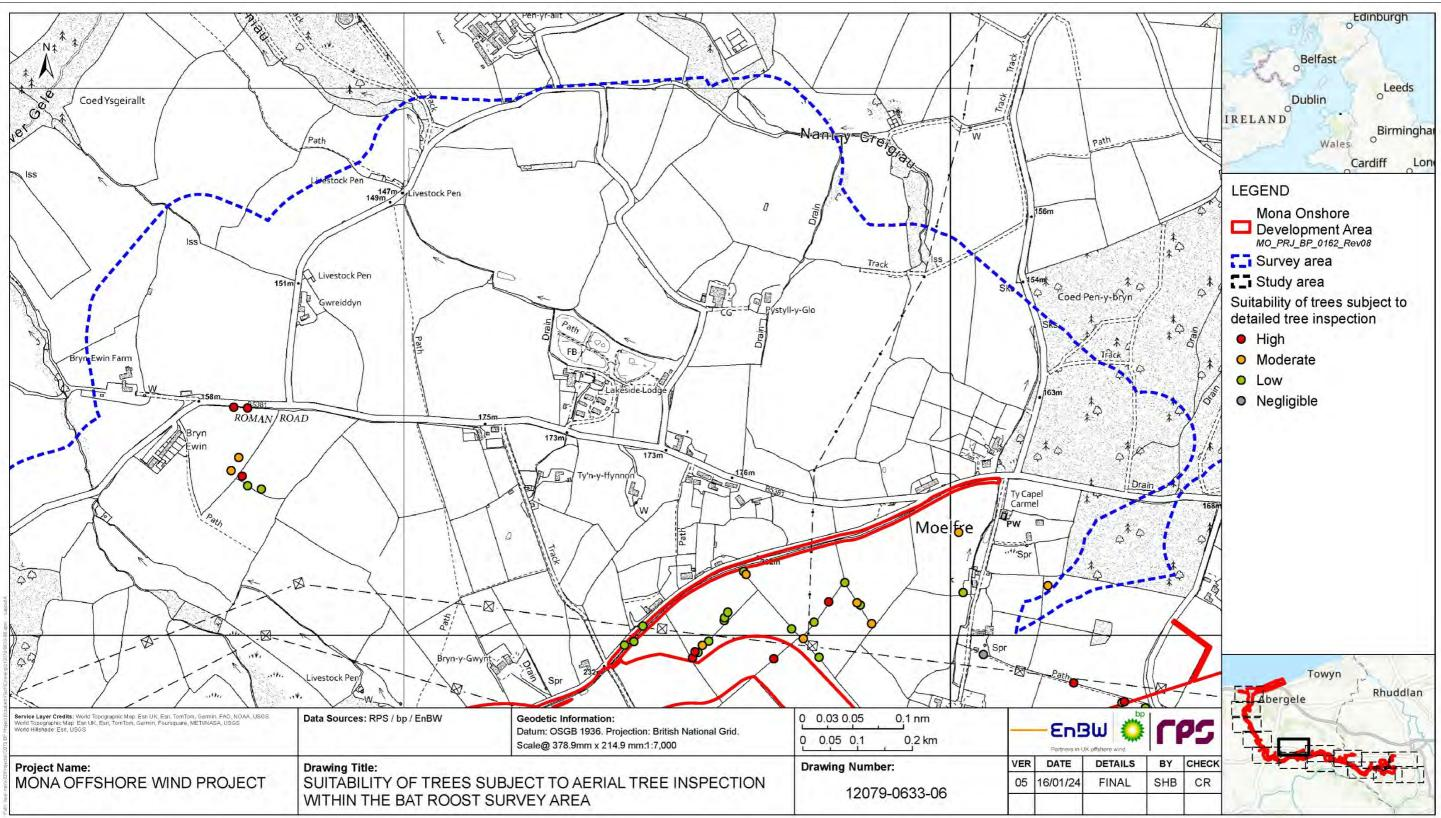


Figure 1.22: Suitability of trees subject to aerial tree inspection within the bat roost survey area.



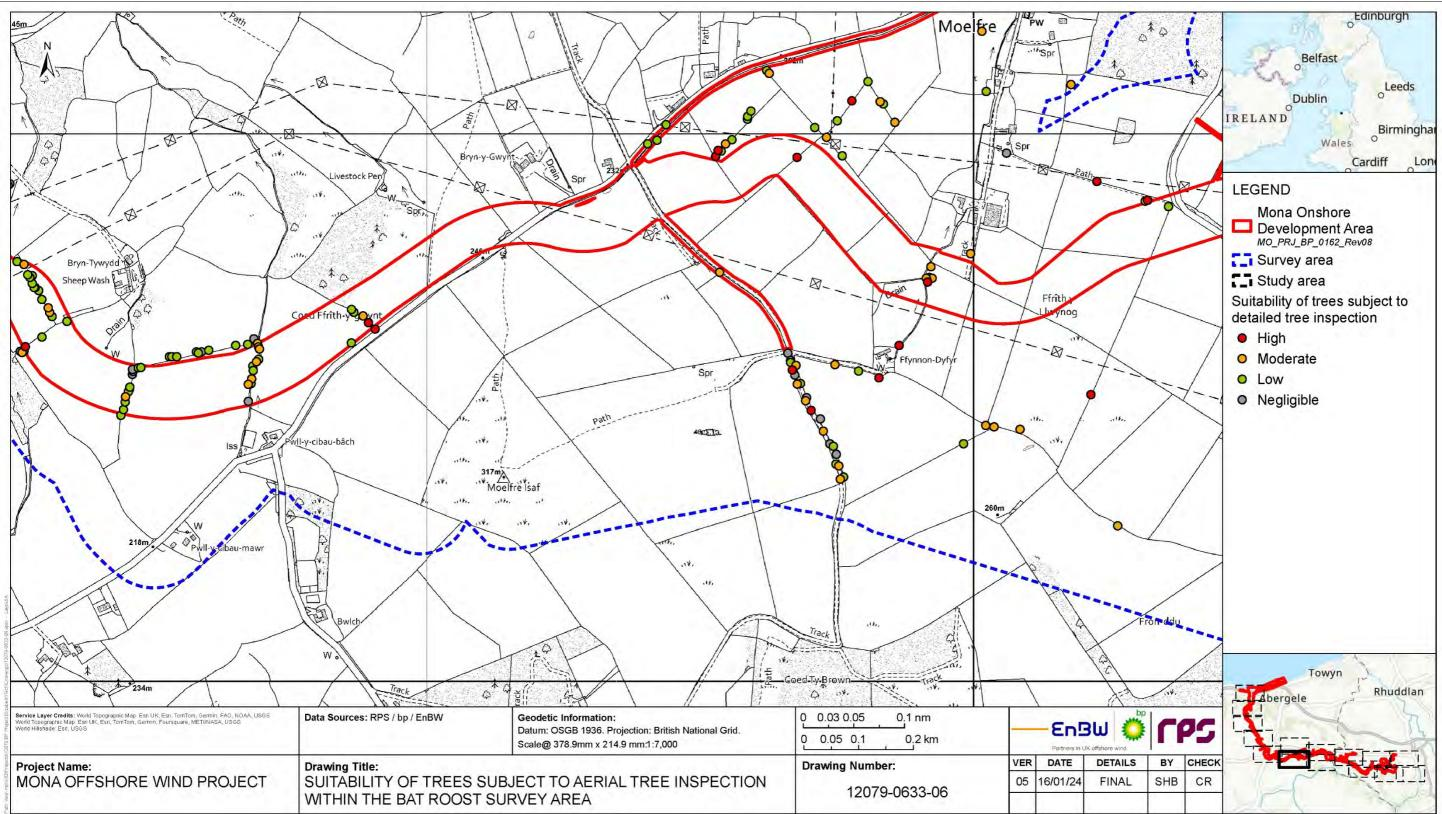


Figure 1.23: Suitability of trees subject to aerial tree inspection within the bat roost survey area.



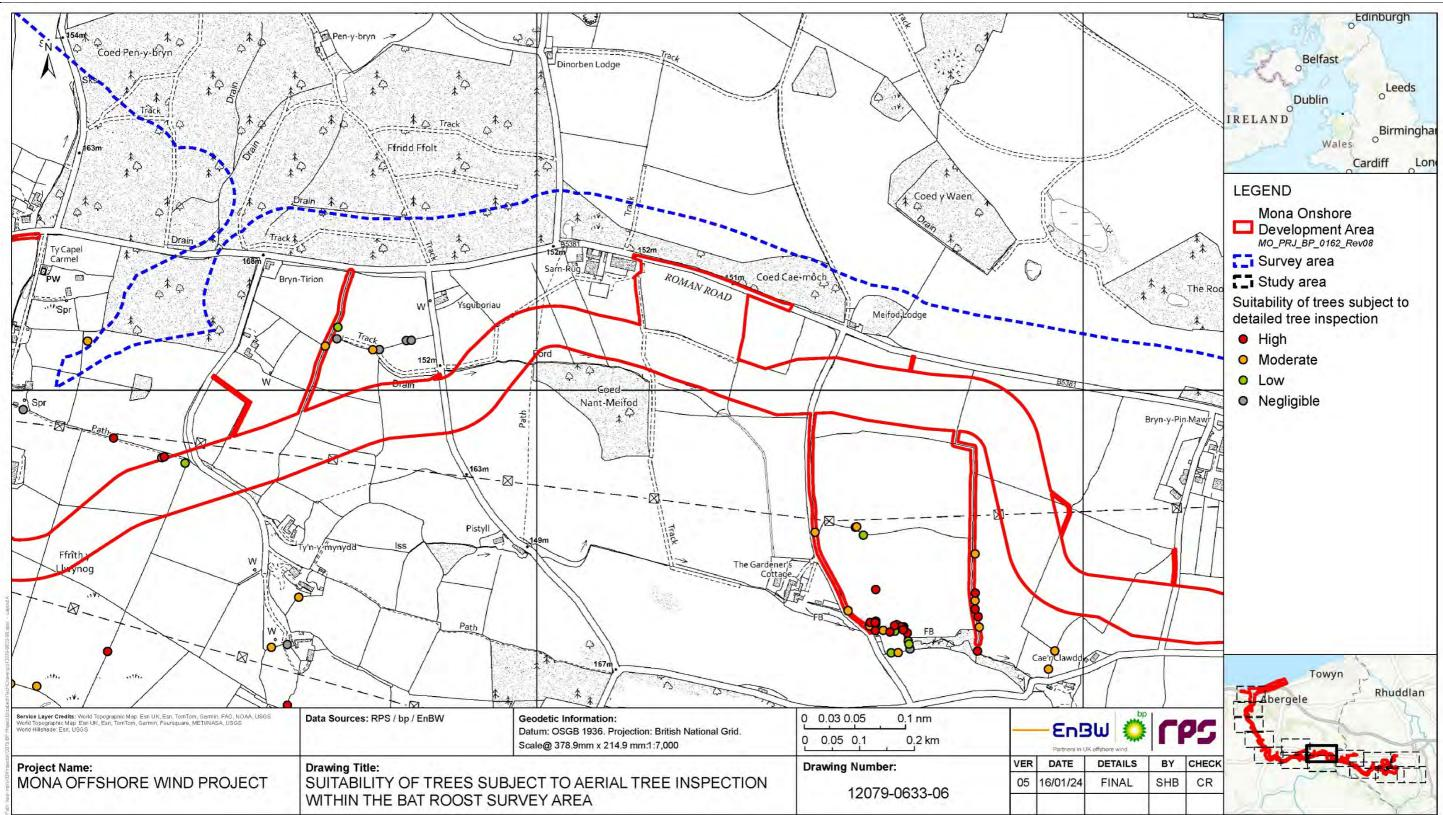


Figure 1.24: Suitability of trees subject to aerial tree inspection within the bat roost survey area.



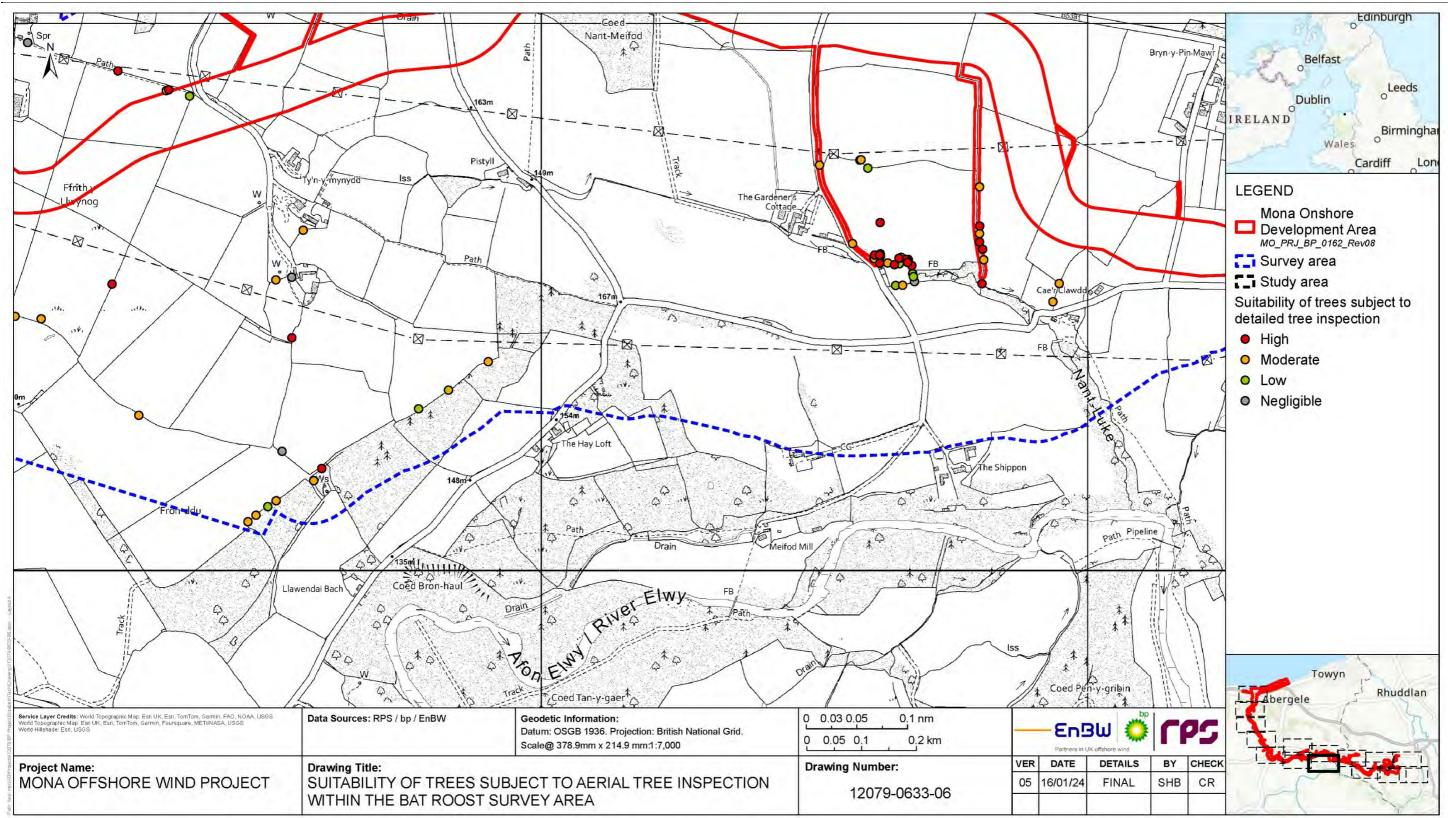


Figure 1.25: Suitability of trees subject to aerial tree inspection within the bat roost survey area.



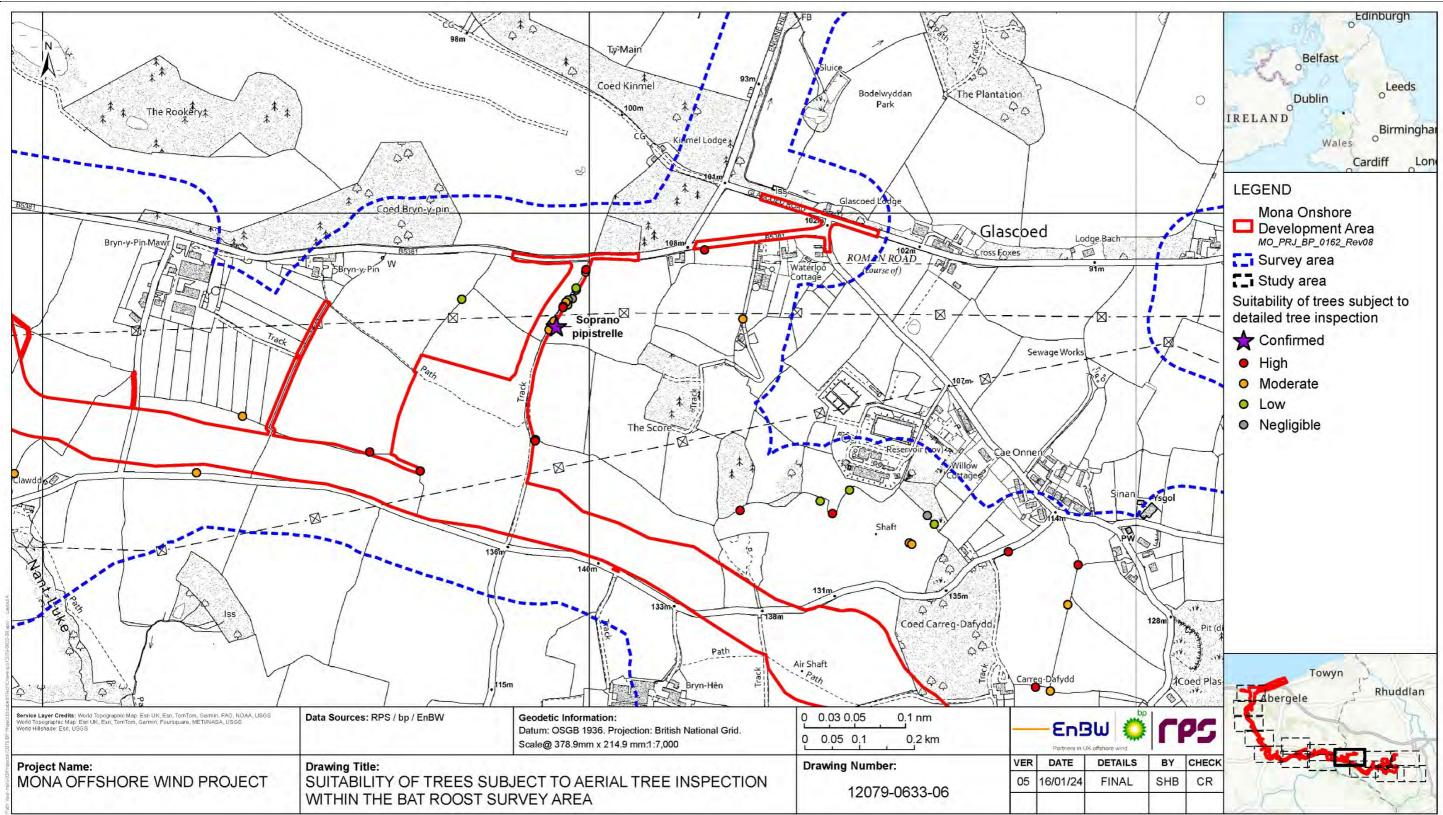


Figure 1.26: Suitability of trees subject to aerial tree inspection within the bat roost survey area.



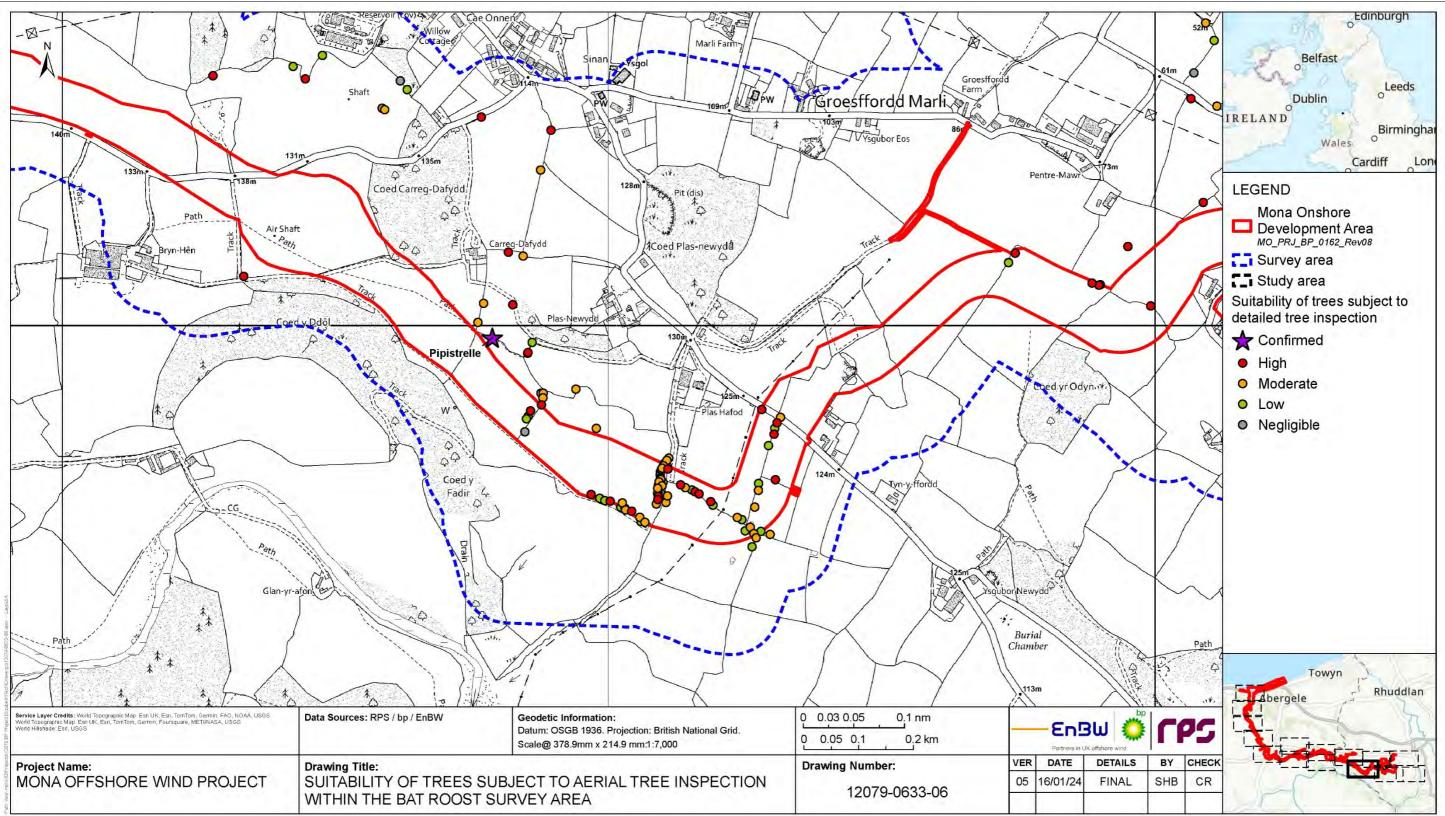


Figure 1.27: Suitability of trees subject to aerial tree inspection within the bat roost survey area.



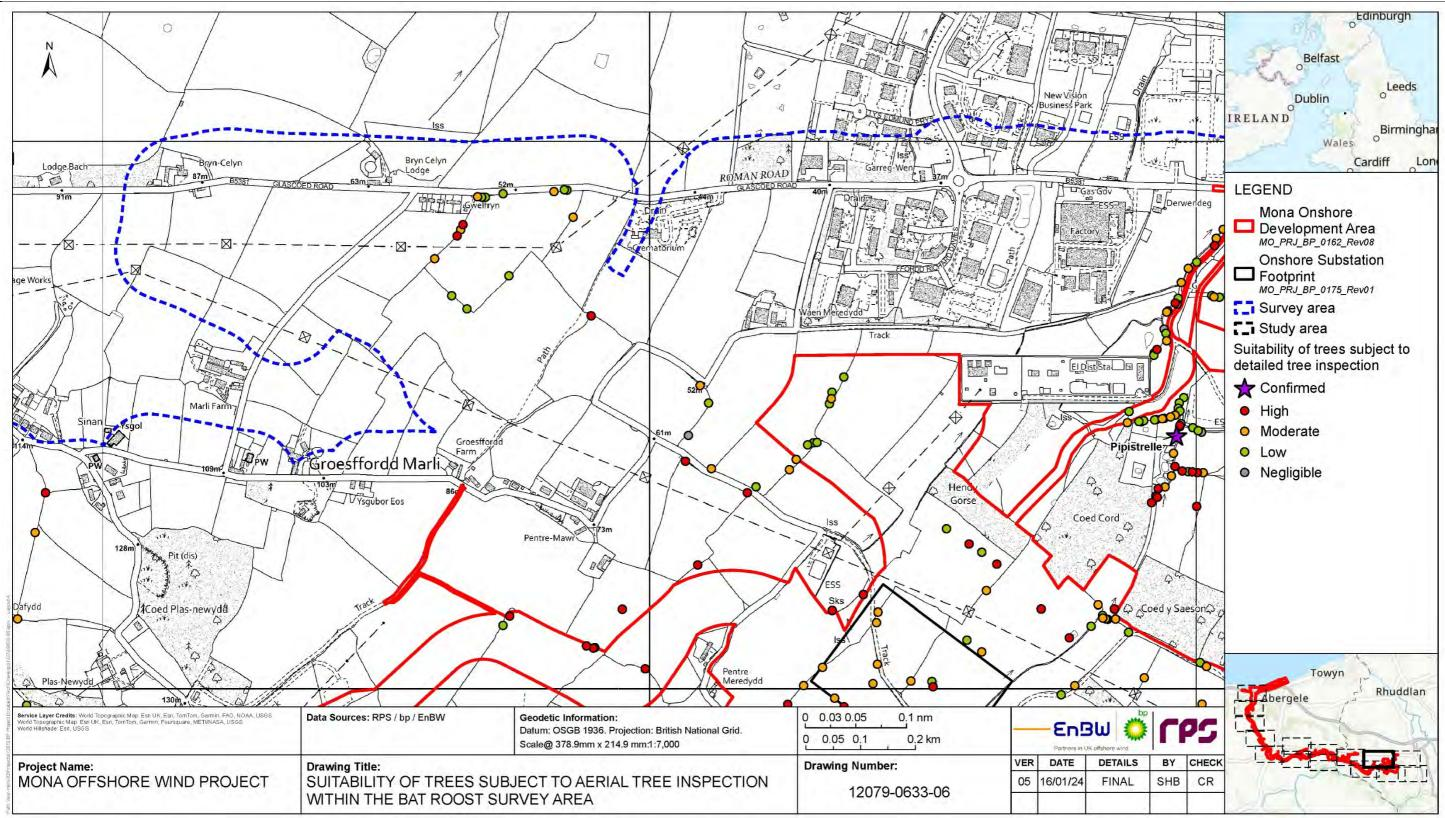


Figure 1.28: Suitability of trees subject to aerial tree inspection within the bat roost survey area.



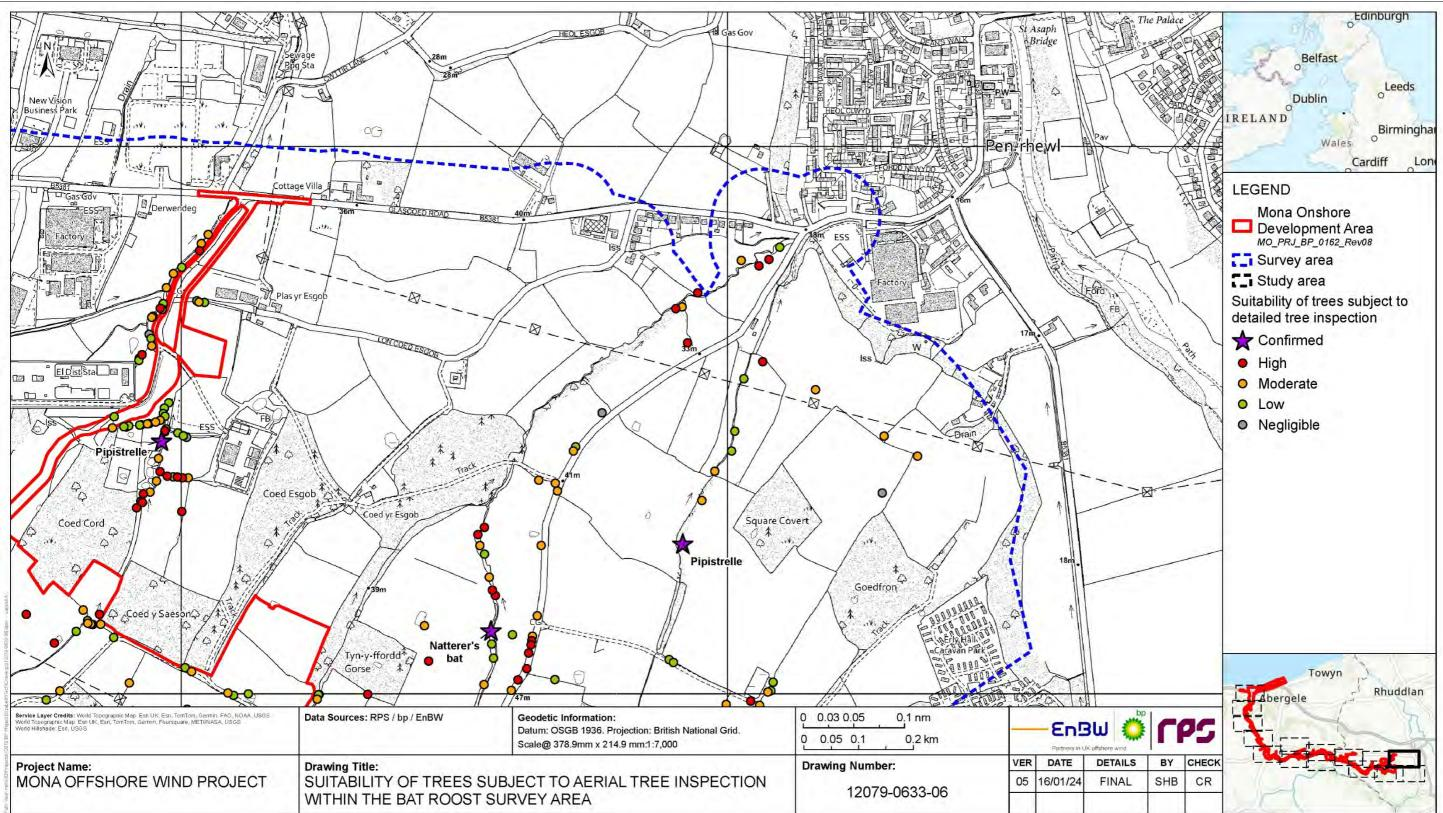


Figure 1.29: Suitability of trees subject to aerial tree inspection within the bat roost survey area.



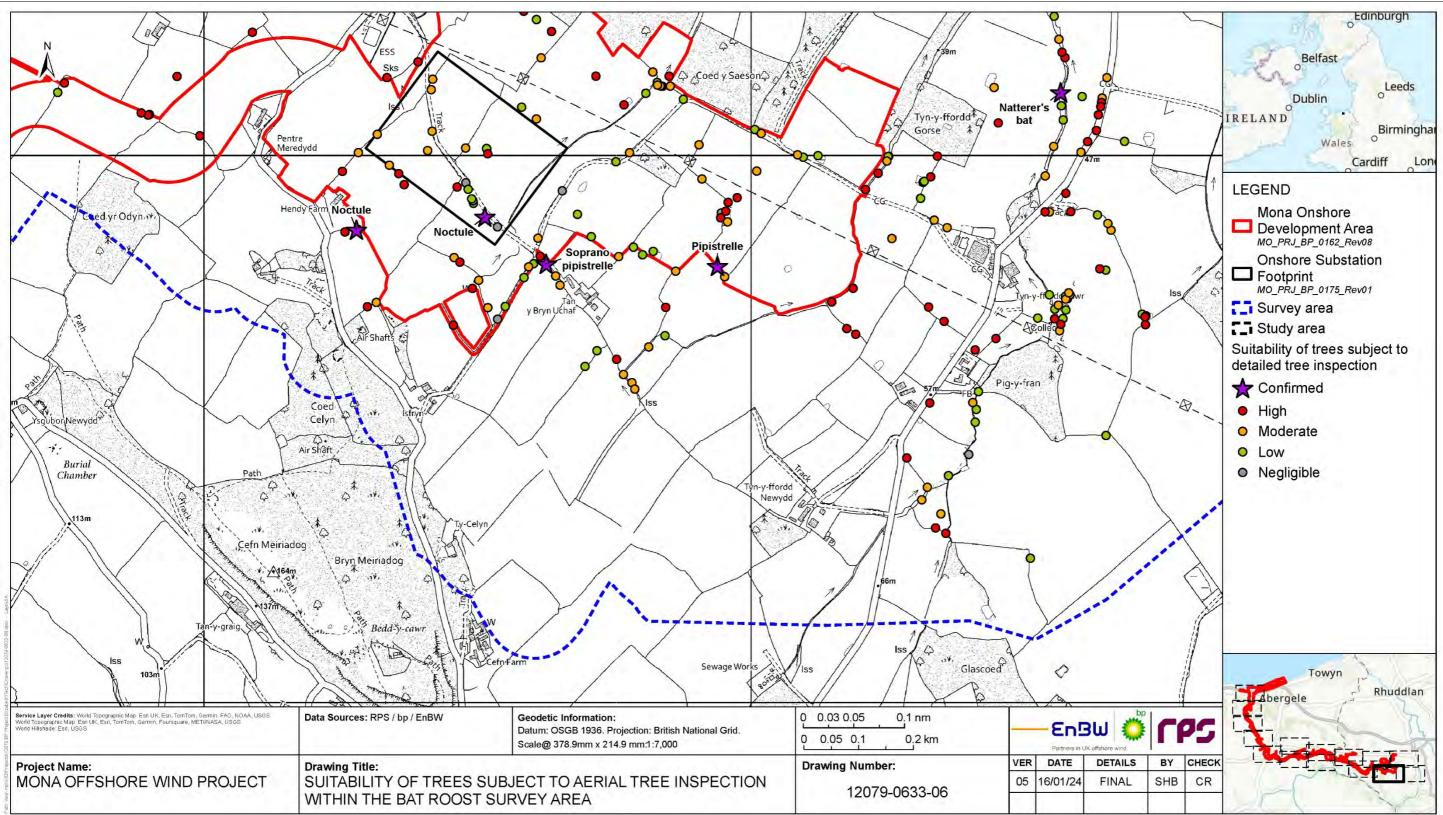


Figure 1.30: Suitability of trees subject to aerial tree inspection within the bat roost survey area.



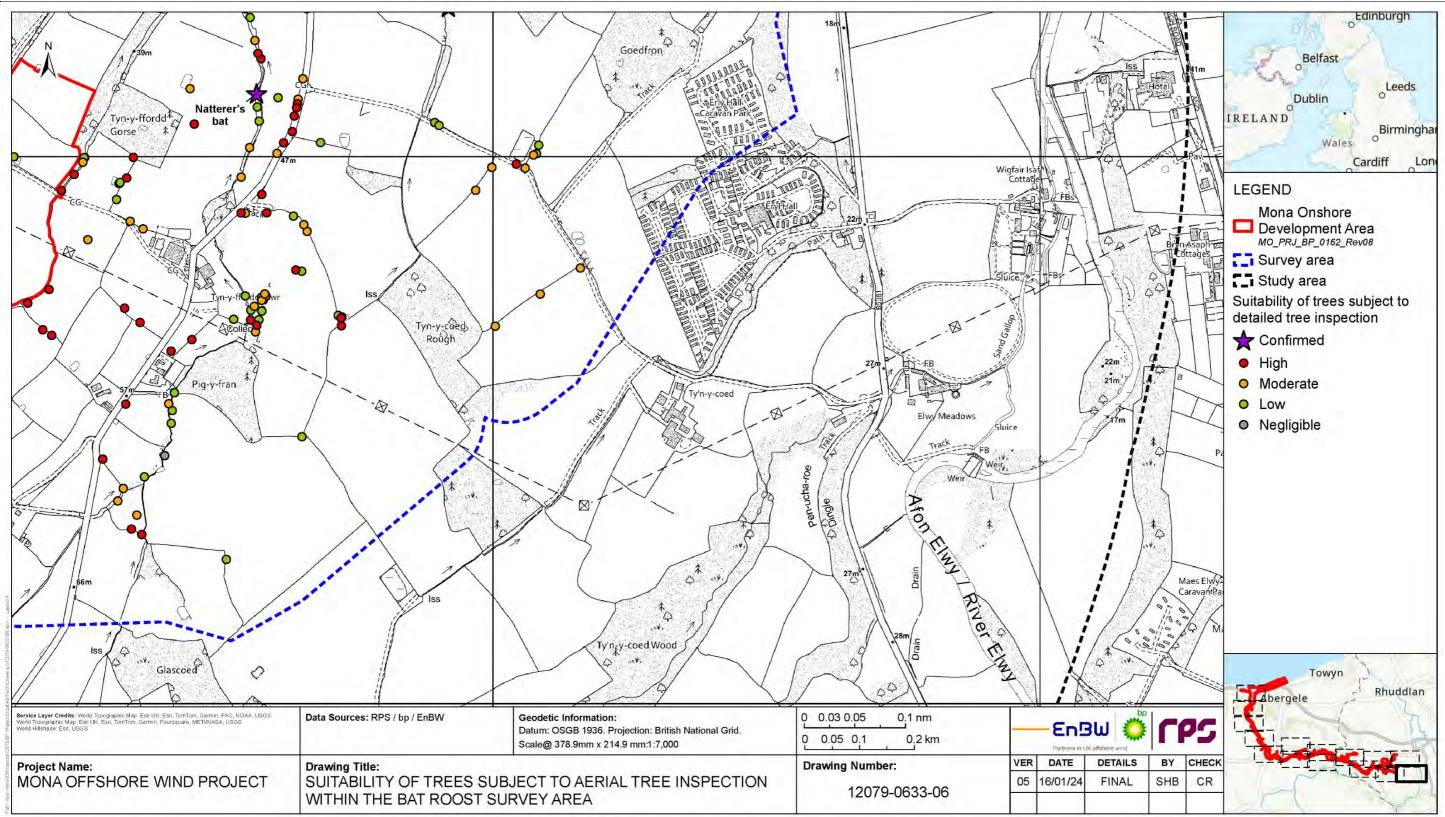


Figure 1.31: Suitability of trees subject to aerial tree inspection within the bat roost survey area.



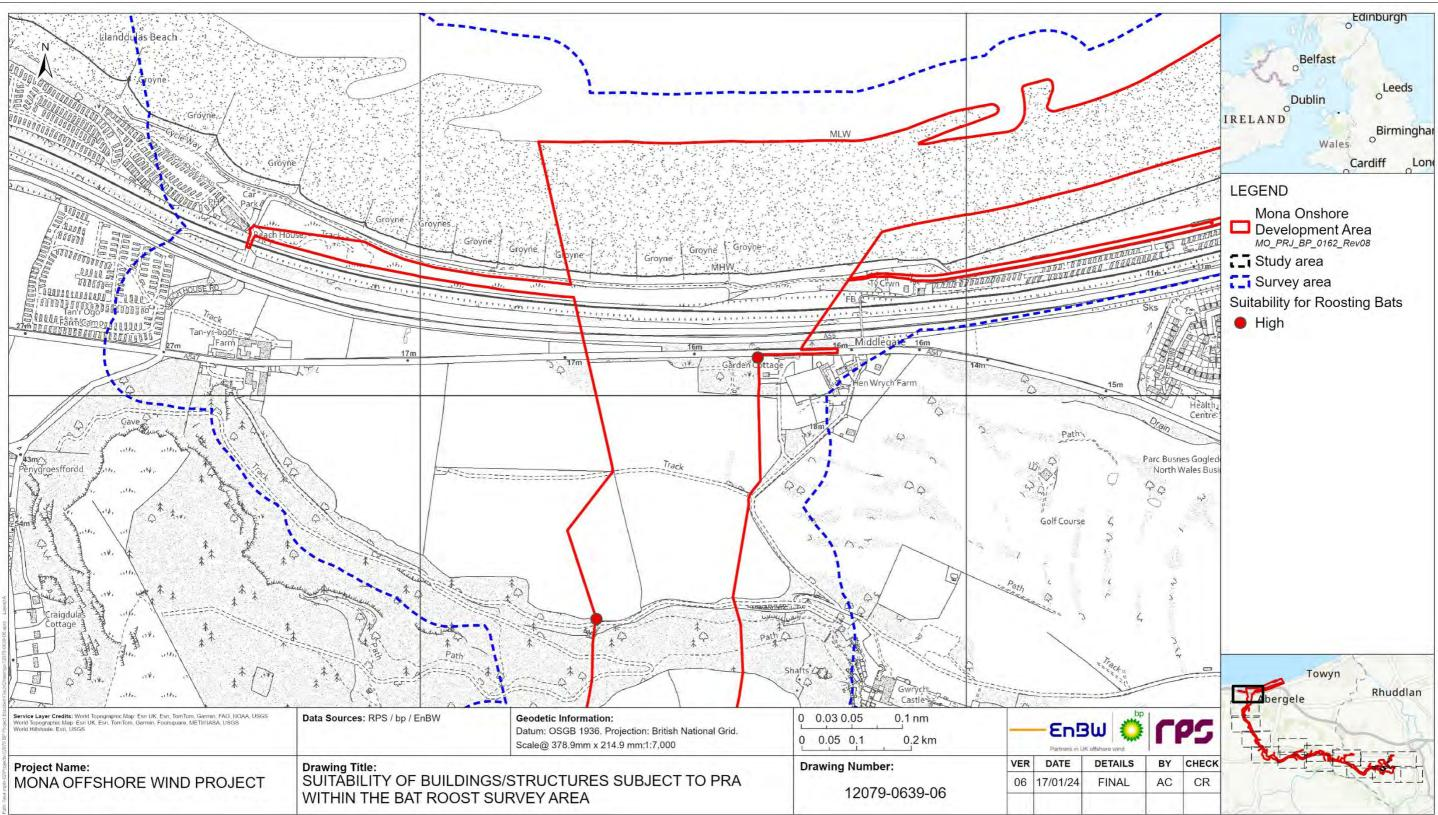


Figure 1.32: Suitability of buildings/structures subject to PRA within the bat roost survey area.



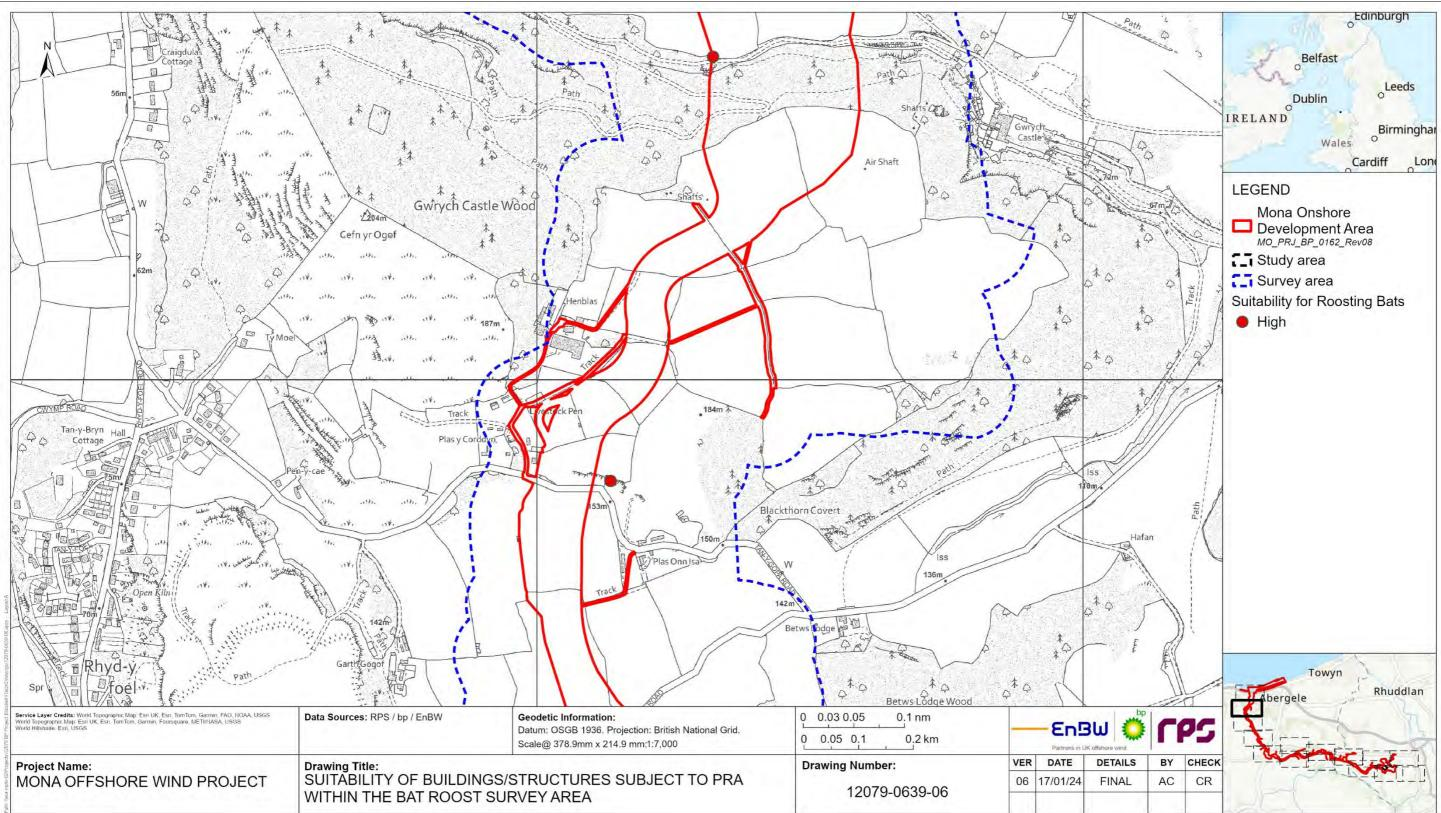


Figure 1.33: Suitability of buildings/structures subject to PRA within the bat roost survey area.



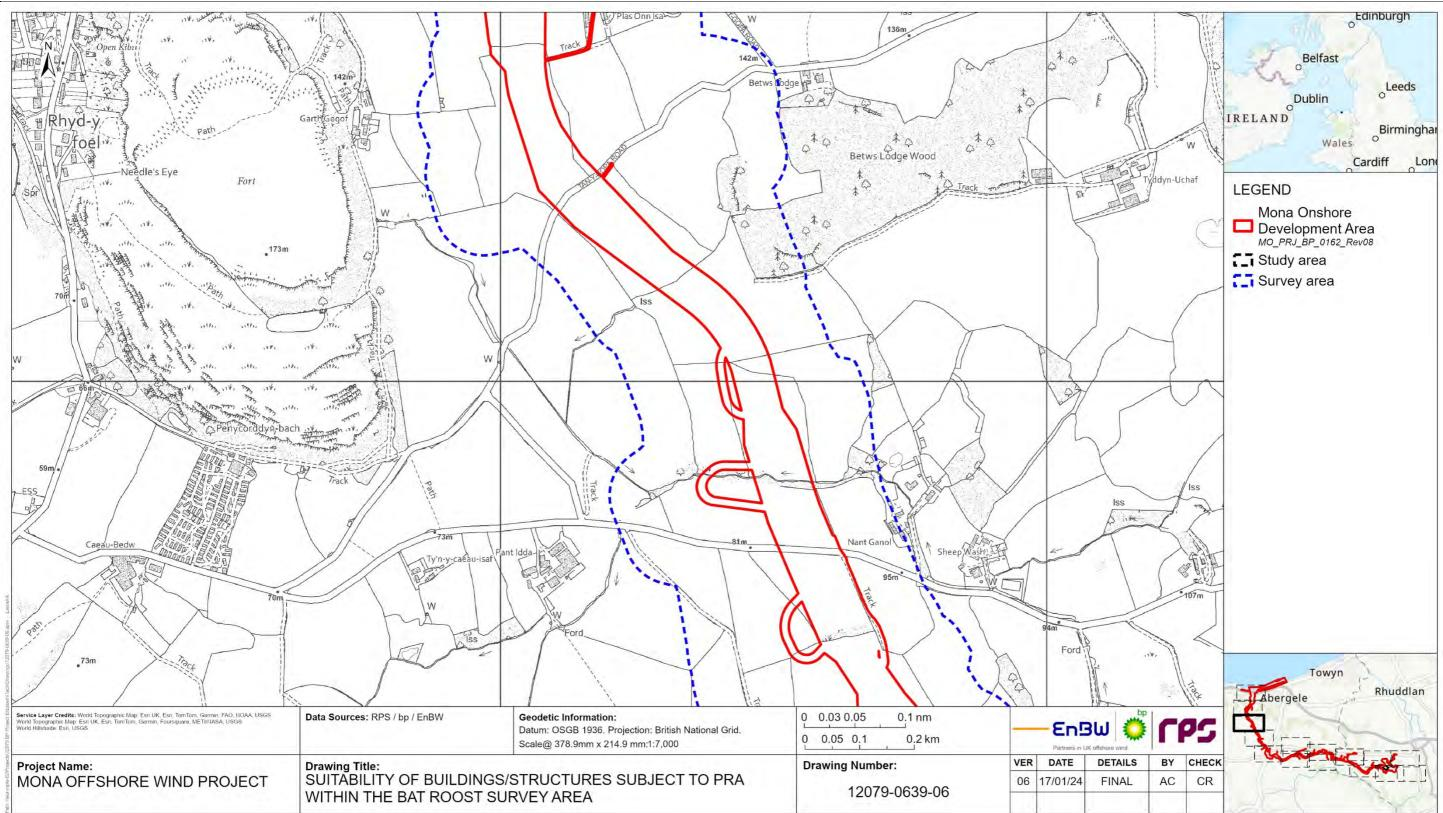


Figure 1.34: Suitability of buildings/structures subject to PRA within the bat roost survey area.



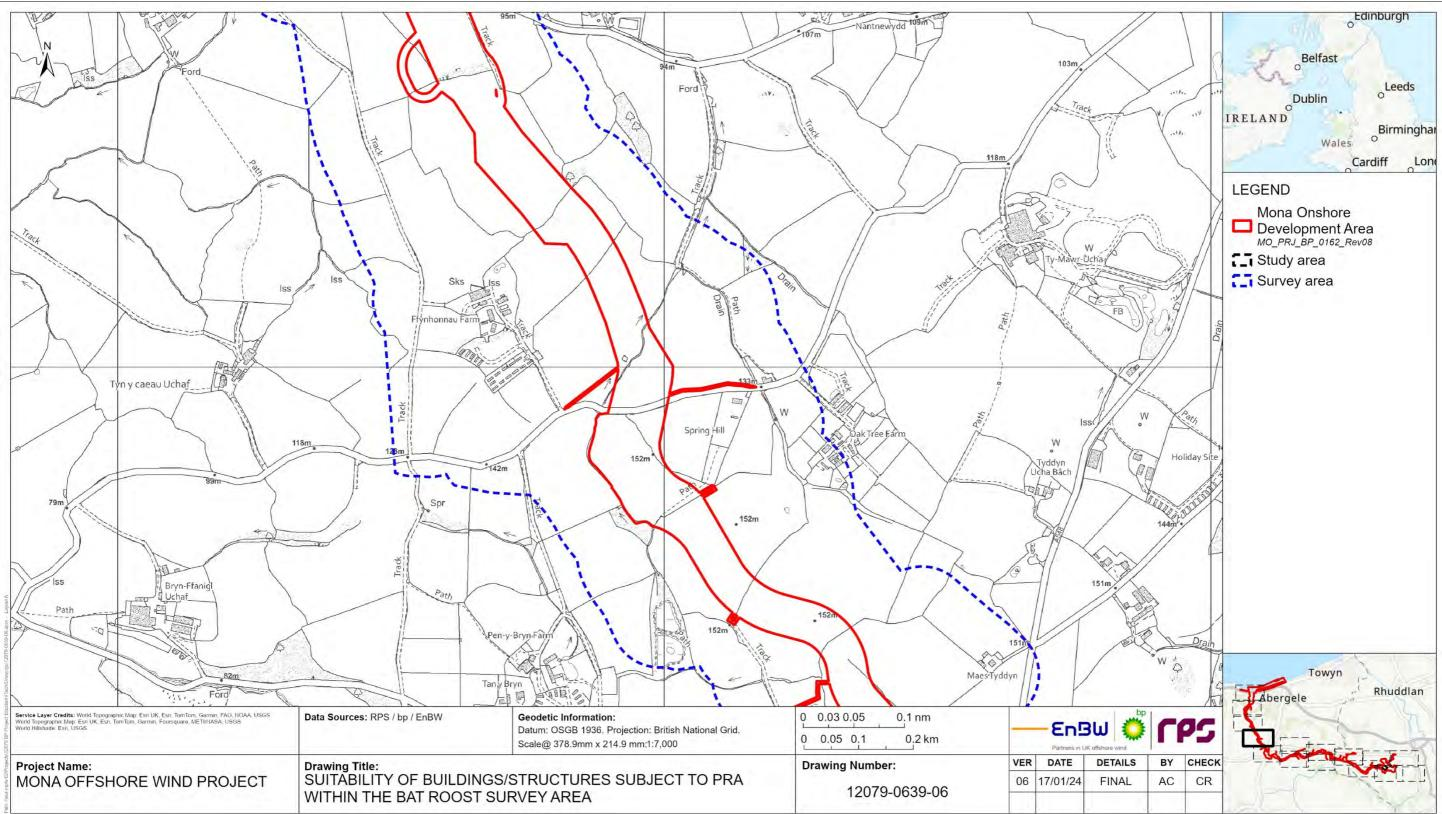


Figure 1.35: Suitability of buildings/structures subject to PRA within the bat roost survey area.



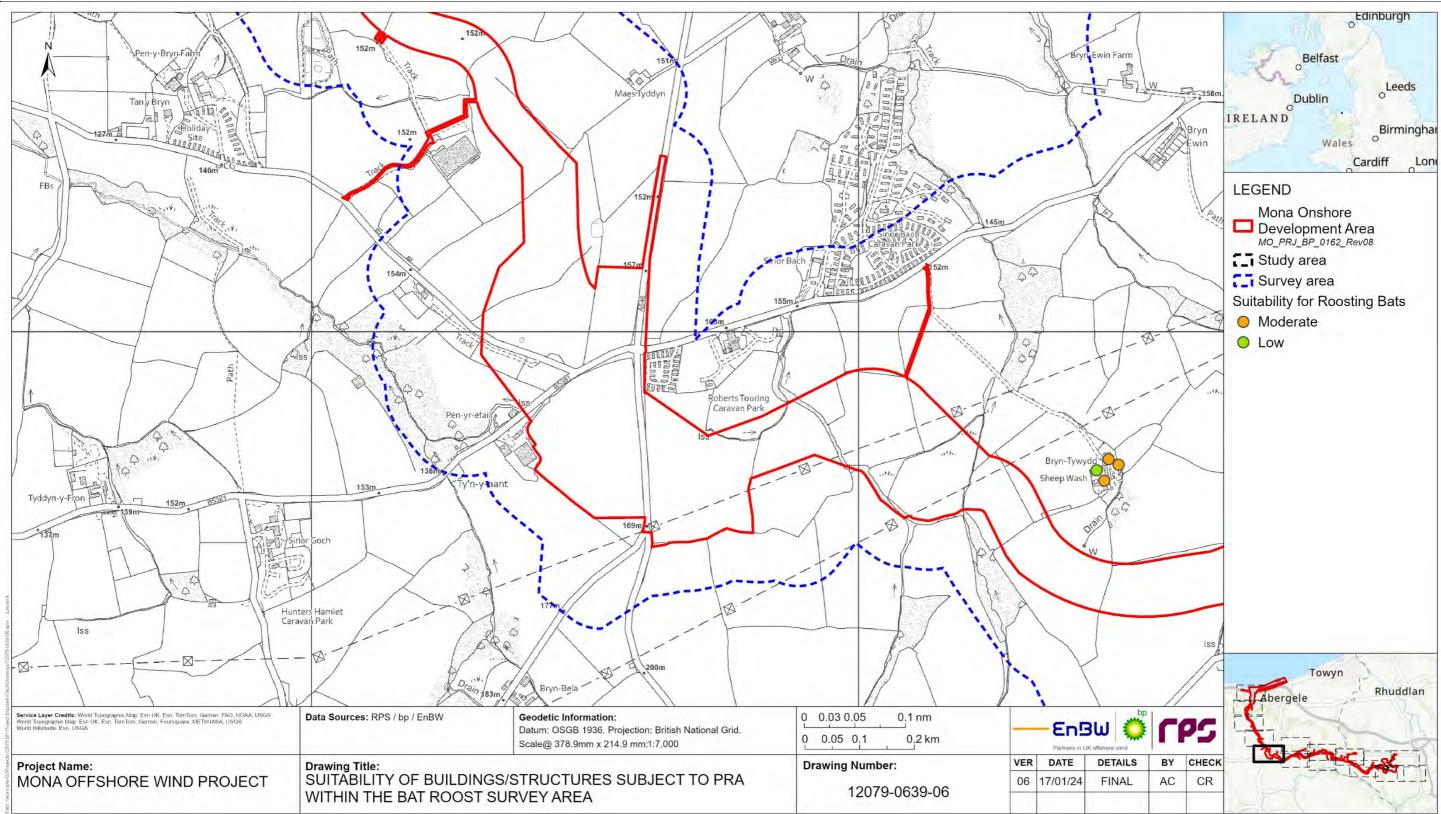


Figure 1.36: Suitability of buildings/structures subject to PRA within the bat roost survey area.



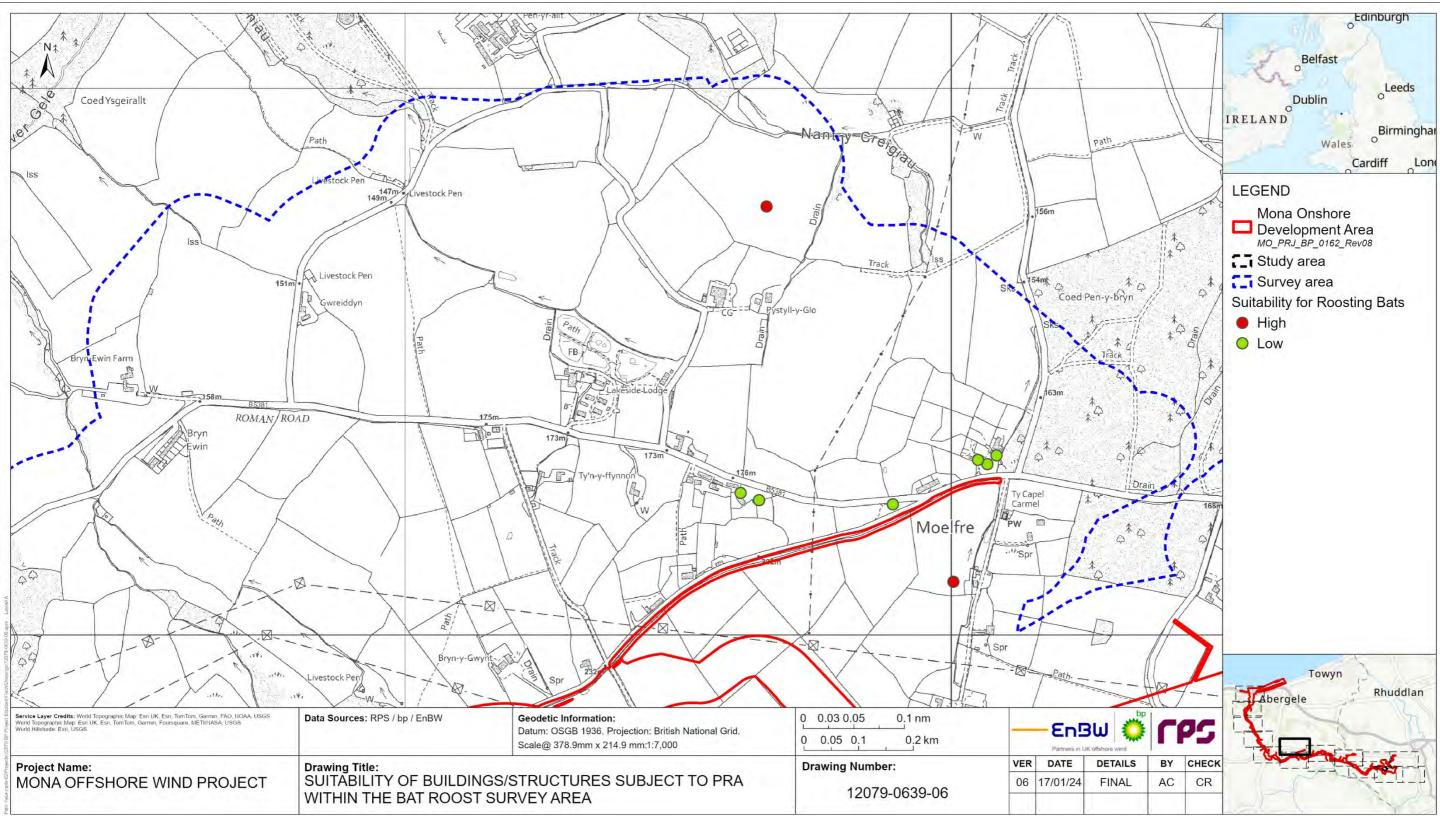


Figure 1.37: Suitability of buildings/structures subject to PRA within the bat roost survey area.



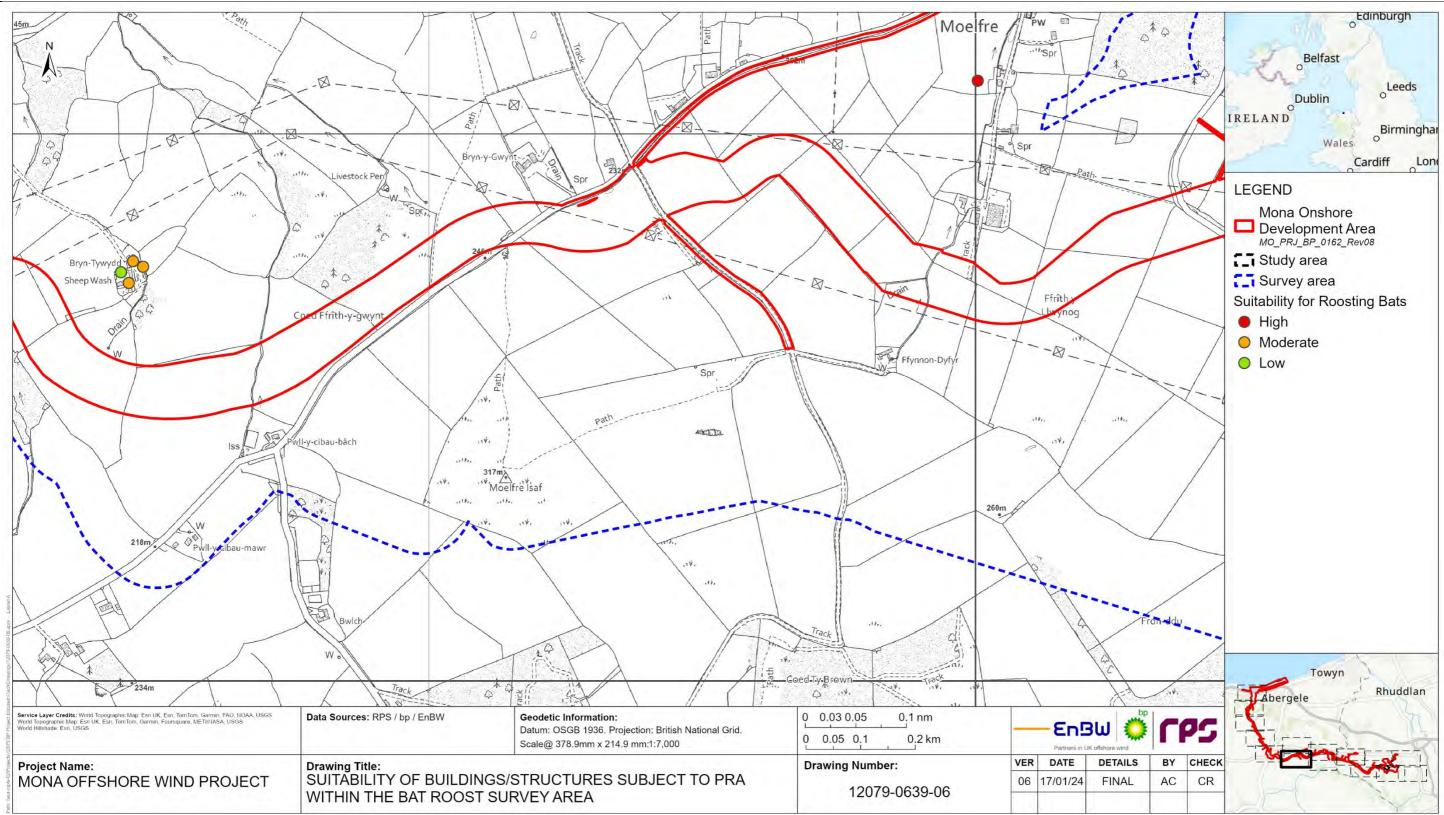


Figure 1.38: Suitability of buildings/structures subject to PRA within the bat roost survey area.



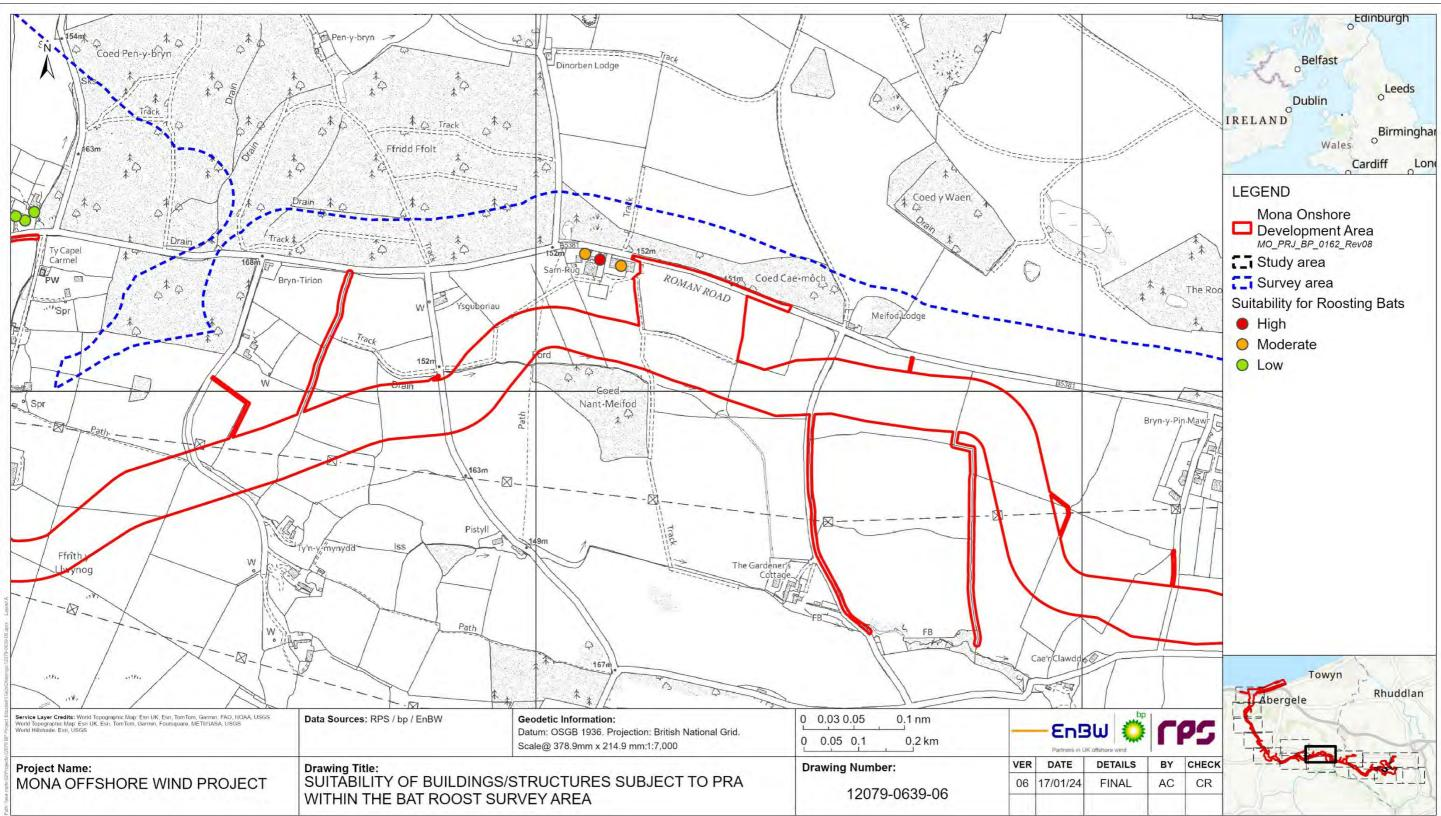


Figure 1.39: Suitability of buildings/structures subject to PRA within the bat roost survey area.



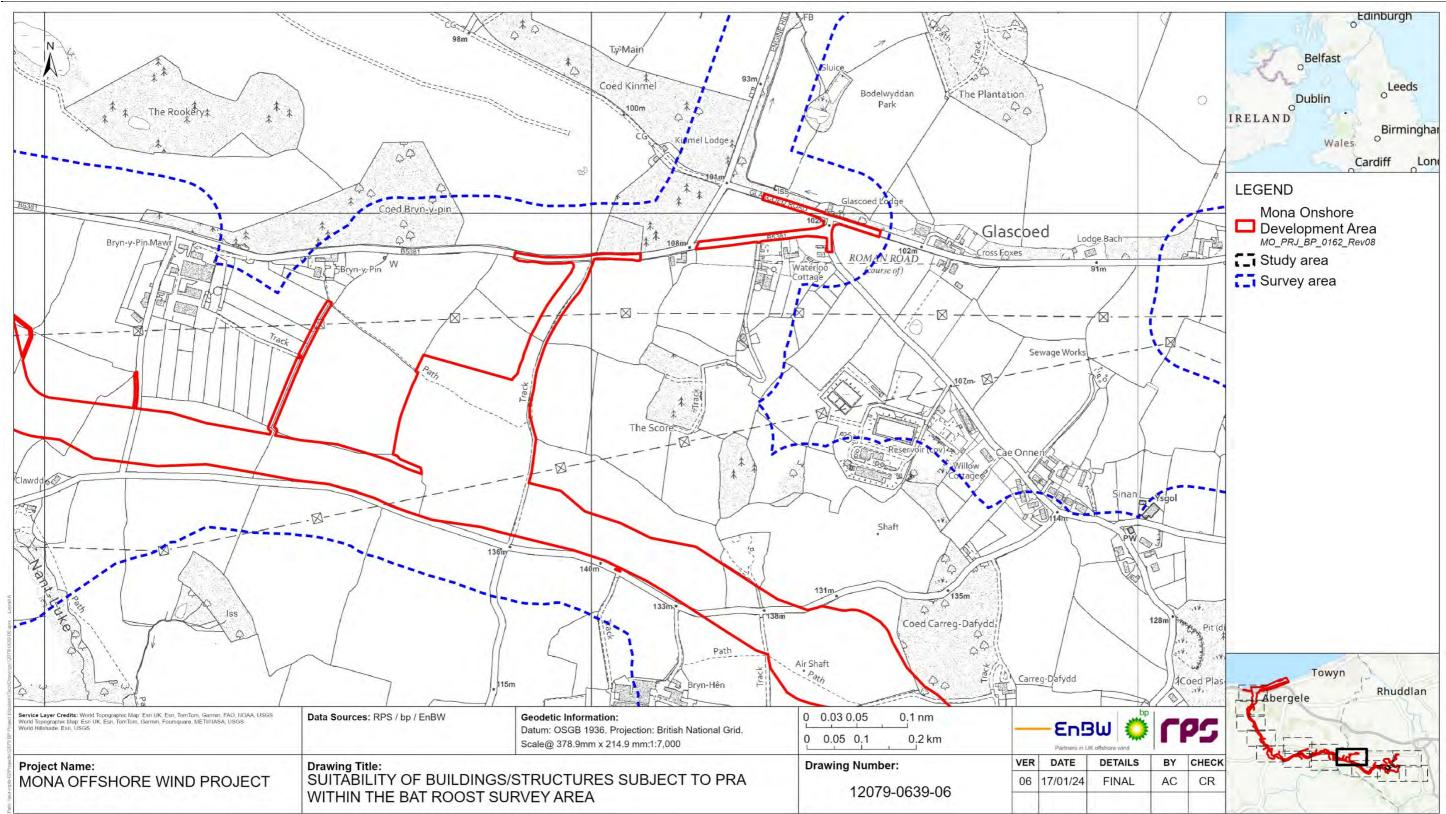


Figure 1.40: Suitability of buildings/structures subject to PRA within the bat roost survey area.



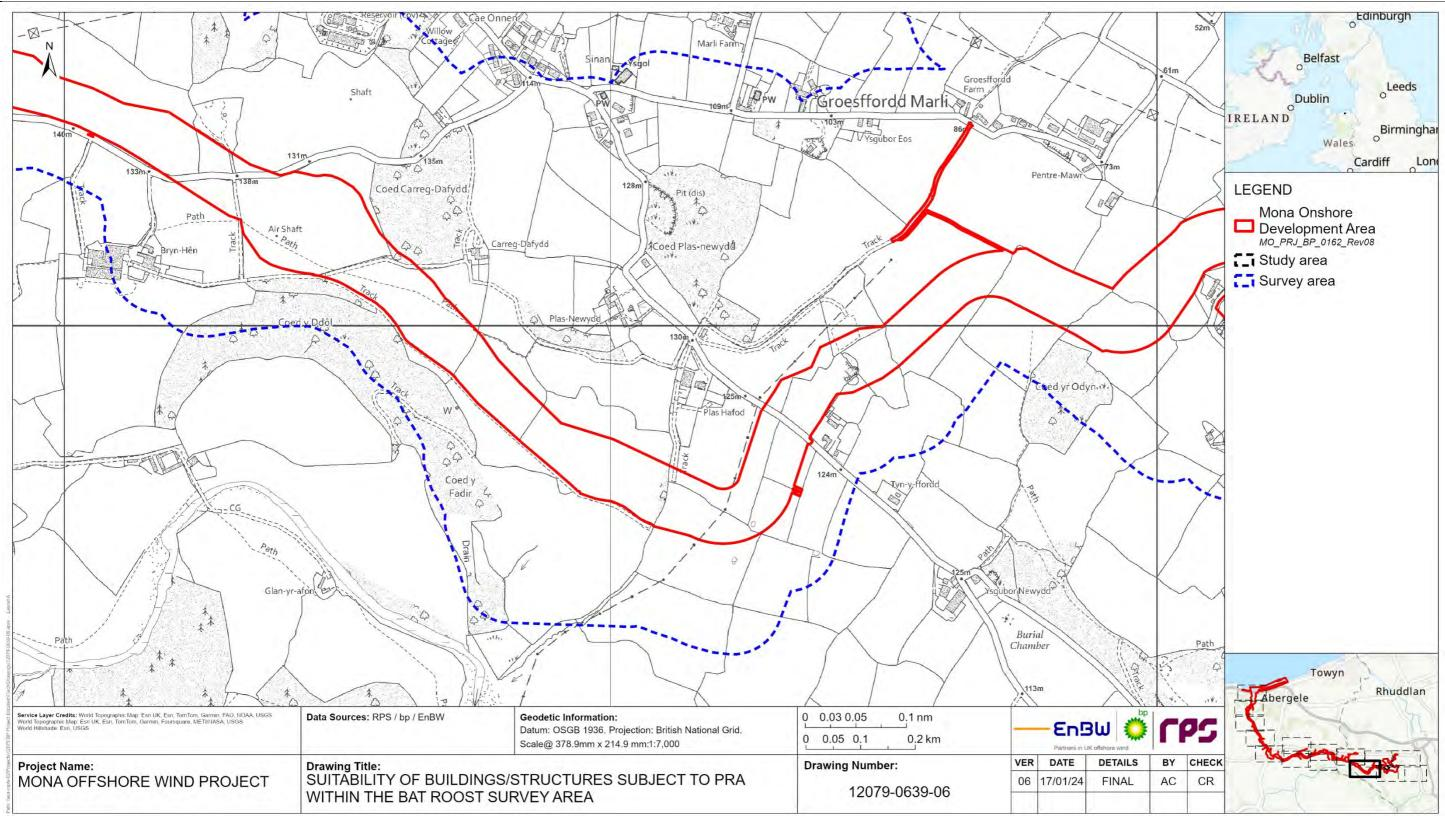


Figure 1.41: Suitability of buildings/structures subject to PRA within the bat roost survey area.



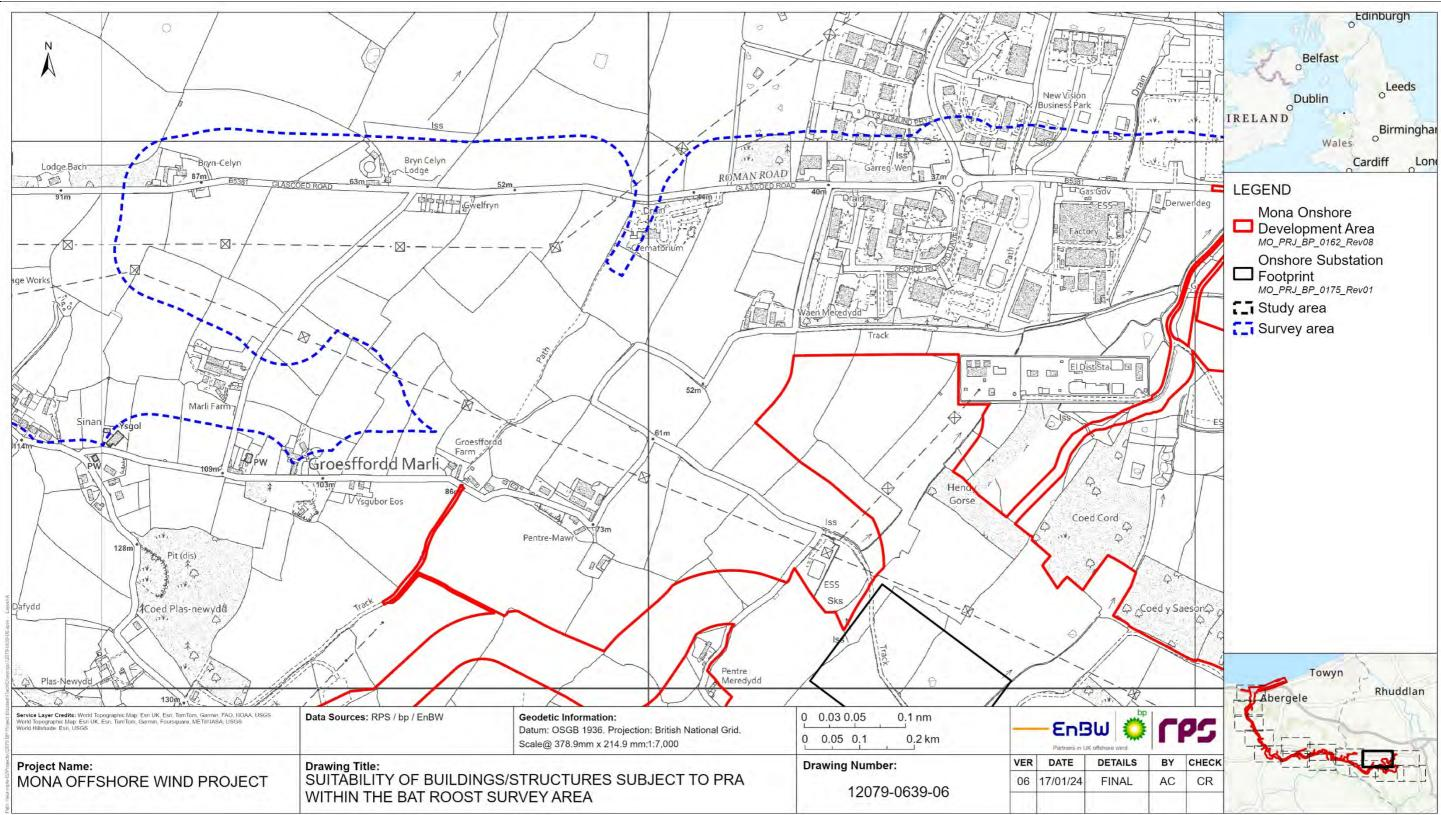


Figure 1.42: Suitability of buildings/structures subject to PRA within the bat roost survey area.



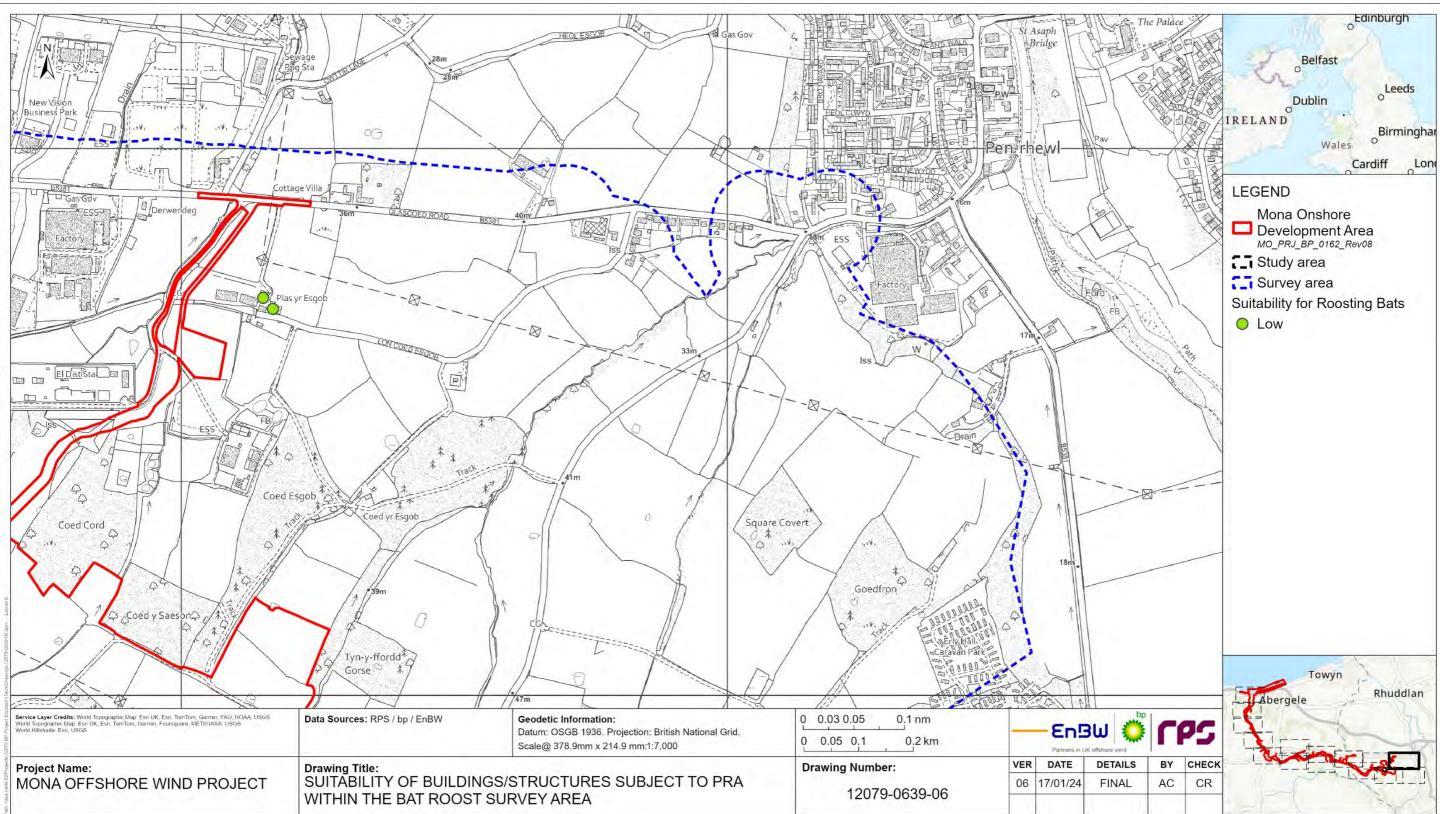


Figure 1.43: Suitability of buildings/structures subject to PRA within the bat roost survey area.



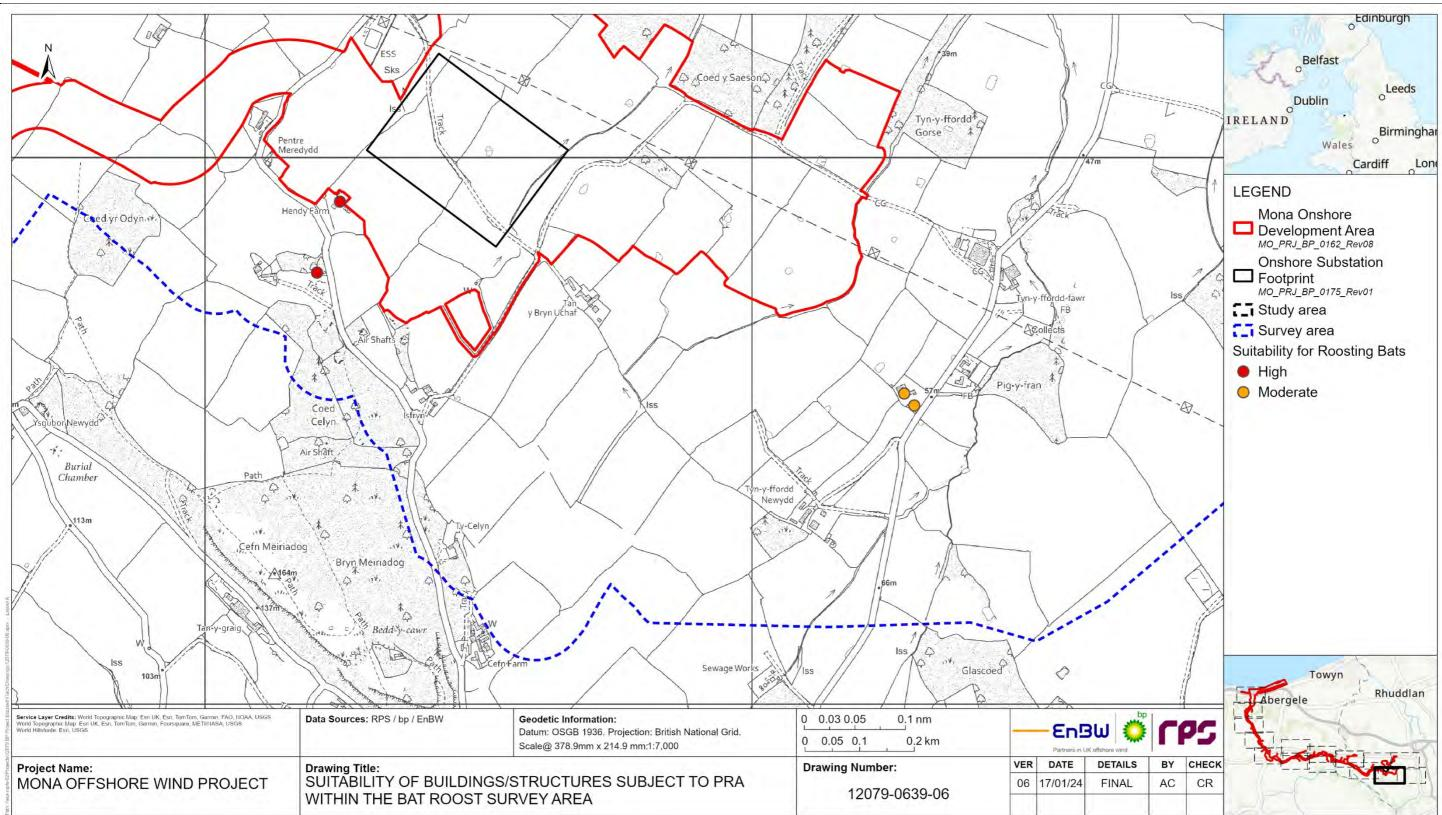


Figure 1.44: Suitability of buildings/structures subject to PRA within the bat roost survey area.

